

Comprehensive Land Report

Information in this report is for guidance purposes only. Purchasers are directed to the guidance notes at the end of this report

Verified data source





This report is created for

Davis Meade

Welcome to your tailored report, your comprehensive guide to everything you need to know about the registered title and boundary of your selected property or land. Unlike other reports, you are about to take a journey that dives deeper, uncovering risks and opportunities relating to the registered title, right up to the boundary edge, and even the airspace above you! We've simplified hard to find and complex data into more meaningful calculations and visualisations, helping you understand and confidently plan your next steps.

Look out for the 'Addland Tips' found throughout the report, these answer some of the commonly asked data questions. For further information and questions, you can also find specialist data pages on Addland. We strive for the highest level of accuracy, this may mean some data questions are not possible to be answered fully, in these cases we will display 'No data available'. For further information you can interact with this report live on <u>addland.com</u>



Title Summary

Summarising the official HMLR title information including, the official polygon(s) and boundaries, title number, type and class of title, postal address(es) and total area size in acres.



Area Insights

A look at the local amenities and points of interest in your area, schools including nurseries, primary and secondary schools in different catchment zones and the local safety statistics.

Protected Areas

Point to point distance calculations, from the edge of your polygon to the intersect of the most important protected areas such as Ancient Woodlands, Listed Buildings, Greenbelt and much more.



Climate & Environmental

Information on key factors relating to climate change and environmental considerations. Data includes Air Quality score, Radon Gas levels, Flood Zones and 100 year predicted Coastal Erosion.



Transport & Infrastructure

Details on transport lines and impact zones including HS2, Public Rights of Way, Waterways and London Underground lines, plus distance calculations to all adopted roads and highways.

Terrain & Agriculture

Analysis of the land including hillside gradients and details of agricultural land use or considerations, such as Safeguarded or Nitrate Vulnerable Zones and Land Use Classification.



Energy & Networks

EPC ratings, Energy cable lines plus nearby connection points, towers, and pylons. Distances from the nearest power stations, including nuclear and sustainable energy production.



Valuation & Ownership

The latest on market sales and rental activity, sales history, local market insights including £/sqft and time on market, Ownership history including neighbouring titles.



Planning & Development

Live planning application records, plus historic activity. Nearby planning applications and their status. Details of the Local Planning Authority and Conservations Zones.

Data sources





This report is created by



Davis Meade

द्धे Agent

Address	3 Market Place, Marshfield, Chippenham, SN14 8NP
Phone	01225891033
Email	enquiries@davismeade.co.uk



Title Summary

Addland has data on over 26 million titles, including the official HMLR registered polygons which details the boundary lines of the title. The data set is updated every month. A single title can have multiple addresses associated with it.

Title Number	WT463232
Title Class	Unknown
Estate interest	Estate in land
Area	14.72 acres / 5.96 hectares
Number of polygons	1



👾 Addland data tips

There are 15 different types of title class ranging from **Absolute Freehold** to a **Rentcharge** class, where there is separate charge of money involved with the title.

An **Estate in Land Interest** tells us more information regarding the ownership of land. There are 8 different types of Estate Interests. Freehold estates are usually held for an unknown or infinite duration, whilst leasehold estates have a fixed or maximum duration.

Title Address not available? Today there are more registered title numbers than there are postal addresses. Your report is based on the official boundaries of the title, so whilst sending a birthday card might be tricky, viewing hundreds of accurate data points and insights is still possible.



Protected Areas

Protected areas are a critical part of your searches when looking to purchase a property or plot of land. Early indications on conditions such as your proximity to protected Ancient Woodlands or Sites of Special Scientific Interest may impact your ability to make changes to the property in the future or pose other factors for your to consider as an owner.

Within this title boundary	
National Landscapes	0 metres
Between 50 and 2000 metres from this land	
Listed Buildings	377 metres
	150
Scheduled Monuments	452 metres
Ancient Woodland	984 metres
Sites of Special Scientific Interest (SSSI)	1,074 metres
Over 2000 metres from this land	
Greenbelt	6,205 metres
	-,
Special Area of Conservation (SAC)	7,615 metres
Local Nature Reserve	8,274 metres
Special Protected Area	26,651 metres
National Nature Reserve	26,723 metres
National Park	60,000 metres
To view all mapped data layers interactively view th	he report on
<u>addland.com</u>	

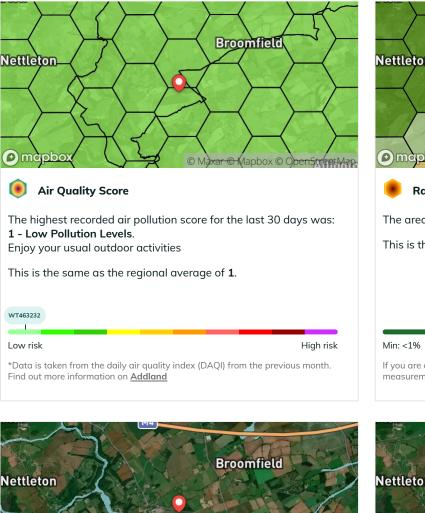
Addland data tips

The distance calculations have been made from the edge of the boundary line to the nearest intersection of a protected area. Some protected areas require accurate boundary measurements before attempting a change, an example of this is Ancient Woodlands, where you must ensure a sufficient **buffer zone of at least 15 metres** is respected. To understand these considerations and their proximity in more detail you can review the layers on the interactive map on <u>Addland</u>

Climate and Environment

ADDLAND

Environmental factors and climate change is not only affecting how we think about our planet but also how we think about our homes. Lending, insurance and general living costs are now directly influenced by changing environmental risks.



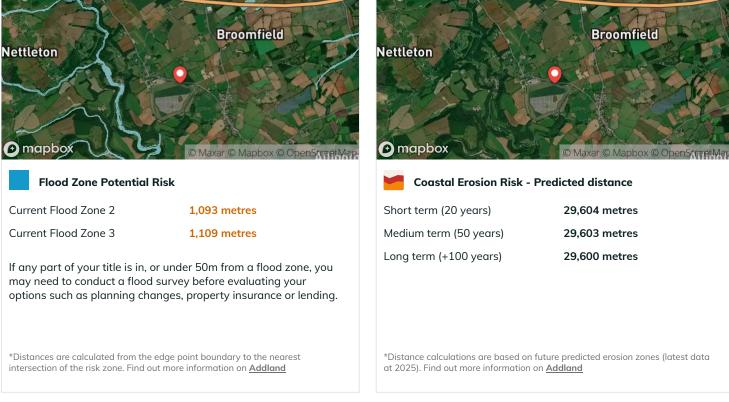


The area has a maximum Radon Gas Risk of Level 3.

This is the same as the national average of Level 3.

WT463232

If you are concerned about high radon gas risk levels, you can order a home measurement pack from the UK Health Agency,

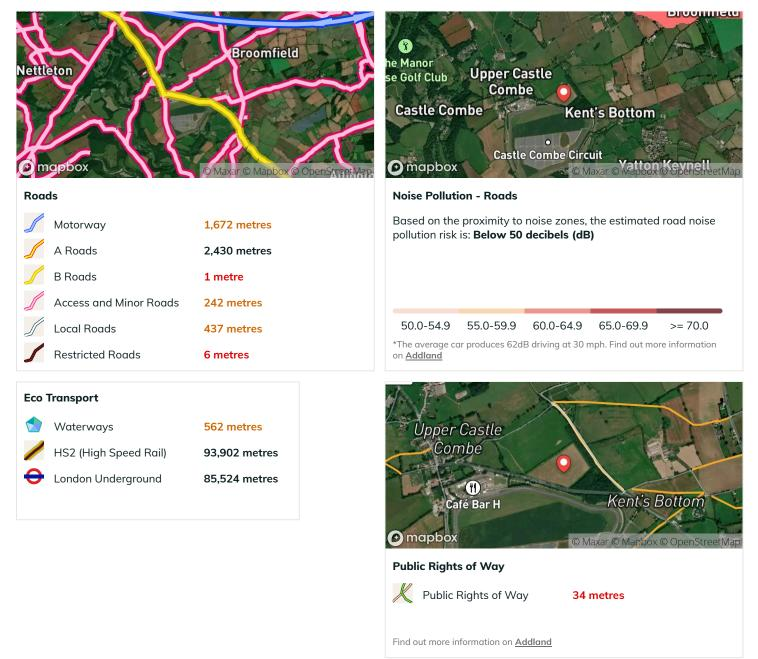


Max. >30%



Transport & Infrastructure

Your proximity to local transport links, the UK's highways network and lower carbon alternatives may play an important part in your decision making. The identification of footpaths and Public Rights of Way also form part of your legal searches and may impact your options in any future changes.



👾 Addland data tips

As the owner or occupier of land with a public right of way, you must adhere to guidelines such to avoid putting obstructions on or across the route including permanent or temporary fences, walls, hedgerows, padlocked gates or barbed wire, as well as to ensure vegetation does not encroach onto the route from the sides or above.

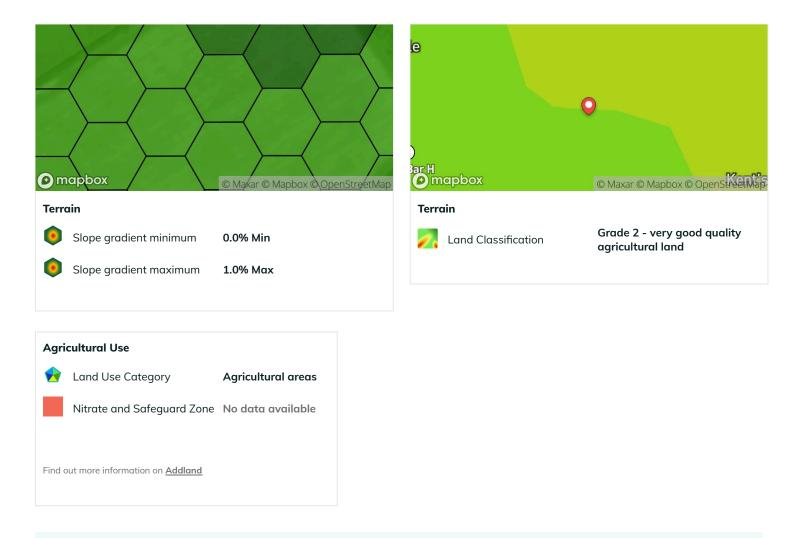
Obstructing a public right of way is a criminal offence. The highway authority has the right to demand you remove any obstruction you cause. If you don't, the highway authority can remove the obstruction and recover the cost from you. More information can be found at <u>gov.uk</u> or by speaking to a property specialised legal expert.



Terrain & Agriculture

ADDLAND

Understanding the gradient of your land and its agricultural value or risk is an important part of your land evaluation. This report provides you with desktop analysis using Ordnance Survey, DEFRA and CORINE data sources, providing you with an early understanding of the lay of the land before physical visits and surveys are undertaken.



👾 Addland data tips

Nitrate Vulnerable Zones (NVZs) are areas designated as being at risk from agricultural nitrate pollution. Concerned about your land? don't panic, about 55% of land in England is also in a NVZ or safeguarded zone. There are a few rules you need to follow if you intend to use any nitrogen fertiliser or store organic manure, you must also take steps to prevent water pollution. If you own agricultural land in a designated Nitrate Vulnerable Zone and do not comply with the guidelines, you may be prosecuted and fined by the Environment Agency.



Energy & Networks

The production, distribution and consumption of energy is a critical part of our lives. Understanding your options from the proximity to active nuclear stations to local biomass production can inform future decisions about the energy you use.

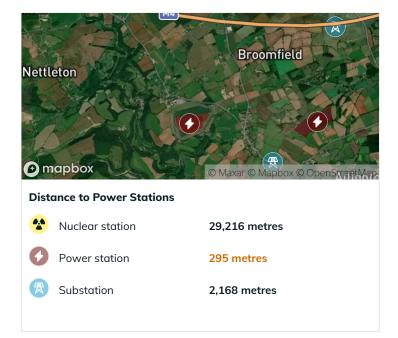


Energy Efficiency Rating

Latest EPC rating Potential EPC rating No data available No data available

Information is available for properties with a current EPC rating generated in the last 10 years.

Cas On	nor If Club Upper Castle Combe stle Combe Castle Combe Castle Combe	Kent's Bottom Circuit C Maxar o Mathon KeyenstleetMap
5	Overground cables	159 metres
\$	Underground cables	8,175 metres
\bigtriangledown	Towers and Pylons	180 metres



👾 Addland data tips

Having an up to date EPC Certificate is a legal requirement for anyone selling their home in the UK, a certificate is valid for 10 years. The average EPC rating is D, and since 2018 all rental properties must meet a minimum rating of E (unless exempt). Knowing the energy performance on any building is critical as it may lead to restricted options regarding lending or insurance.



Ownership

Title number	WT463232
Ownership Category	Private or Unknown
Number of proprietors	1

For all non private ownership view the details of all the associated proprietors registered under this title.

Title record	
Name	Private or Unknown
Category	No data available
Address	No data available
Tenure	No data available
Date	No data available
Price Paid	No data available

👾 Addland data tips

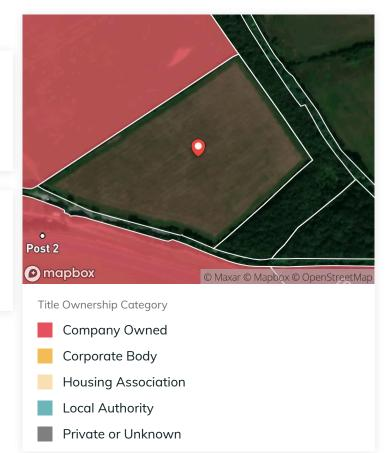
Although we are unable to publish these in the report, most private owner details are available from HMLR, you can request a digital or physical copy of the title register from the government portal or contact Addland to order a digital version directly.

What is a title register? An official document that acts a bit like a title or property ID card, holding the owners name, lender details and other important information relevant to the title. A title plan details the officially defined territory as recorded by HMLR, outlining the extent of any ownership.

Neighbouring title boundaries and ownership category

	Neighbouring t	itle
	Title Number	<u>WT458857</u>
	Name	Suffolk Life Annuities Limited
	Category	Company Owned
	Tenure	Freehold
ļ		
	Neighbouring t	:*!^
I	iveighbouring t	lue

Title Number	<u>WT467630</u>
Name	Private or Unknown
Category	No data available
Tenure	No data available





Planning & Development

There are no active or historic planning applications found that are related to this title address.



ADDLAND

Planning Activity

Here you can find a selection of the current or historic planning applications that have been submitted in the nearby area. You are able to explore each application in more detail by clicking on the application number and accessing all associated documents on the local planning authority portal.

To view more planning applications in the area head to the research map on <u>Addland</u> to use the full planning application data layer and filters.

Nearby planning applications

Application type	Historic applications	Application type	applications
Application number	N/13/00641/FUL	Application number	N/07/02858/FUL
Address	Land off the B4309, Castle Combe, Wilts.	Address	Land at Summer Lane Cottage, Upper Castle Combe, Wiltshire
Submission date	04/03/2013	Submission date	No data available
Status	Approved	Status	
Application summary	installation of new vehicular access and gate off	Application summary	erection of studio/hobby room/office/occasional
		Application summary	erection of studio/nobby room/omce/occasional
1			
Application type	Historic applications	Application type	applications
Application number	PL/2024/04869	Application number	N/06/00392/FUL
Address	Summer Lane Cottage, Summer Lane, Castle Combe, Chippenham, SN14 7LQ	Address	Summer Lane Cottage , Summer Lane, Castle Combe, Chippenham, Wiltshire, SN14 7LQ
Submission date	29/05/2024	Submission date	No data available
Status	O Approved	Status	⊘ Approved
Application summary	proposed single storey lean to extension to form	Application summary	erection of detached double garage
Application type		Application to an	
Application type		Application type	applications
Application number	N/90/02595/FUL	Application number Address	N/90/00876/FUL
Address	Summer Lane Cottage Summer Lane Yatton Keynell YATTON KEYNELL	Address	Summer Lane Cottage Summer Lane Yatton Keynell YATTON KEYNELL
Submission date	No data available	Submission date	No data available
Status	Approved	Status	⊘ Approved
Application summary	single storey extension and canopy above door	Application summary	extension to dwelling and garage
Application type	Historic applications	Application type	Historic applications
Application number	N/10/01818/S73A	Application number	<u>N/01/02814/FUL</u>
Address	HOUSE OF FLAVOURS, UNIT 1&3, THE BARN, UPPER CASTLE COMBE SN14 7HB	Address	Sportsfield , Upper Castle Combe, Chippenham, Wiltshire,
Submission date	13/09/2010	Submission date	17/01/2002
Status	Other	Status	Approved
Stutus			

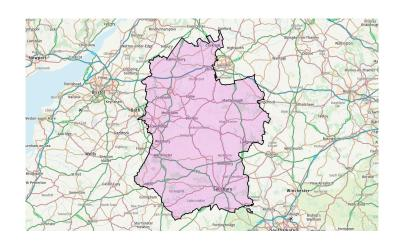


Application typeImitation equilicationsApplicationsMESODATAGEURApplication numberNOXONTAGEURApplications numberMESODATAGEURSubmission date20092002StatusCastle Combe Crickit LU Upper Costle CombySubmission dateImitationsSubmission dateSubmission dateApplication numberNOZONTZAFULApplication numberMesode couliableApplication typeopplicationsApplication numberMesode couliableApplication typeopplicationsApplication numberMesode couliableApplication numberNOZONTZAFULApplication numberMesode couliableApplication numberNOZONTZAFULApplication numberMesode couliableApplication numberNOZONTZAFULApplication numberMesode couliableApplication numberNOZONTZAFULApplication numberMesode couliableApplication numberNOZONTZAFULAddressCastle Combe Crickit Lu Upper Costle CombeApplication numberNOZONTZAFULAddressCastle Combe Crickit Lu Upper Costle CombeApplication numberNOZONTZAFULAddressCastle Combe Crickit CombeApplication numberNOZONTZAFULAddressCastle Combe Crickit Lu Upper Costle CombeApplication numberNOZONTZAFULApplication numberNOZONTZAFULApplication numberNOZONTZAFULAddressCastle Combe Crickit Annotability Annotability Annotability Annotability Annotability Annotability Annotability Annotability Annotability Application numberApplication numberNOZO
Address Sportafield, Upper Castle Combe, Chippenham, Withink. Address Castle Combe Circuit Ld Upper Castle Combe Castle Combe Circuit Ld Upper Castle Combe Castle Combe Castle Combe Castle Combe Castle Combe Castle Combe Castle Combe Castle Combe Castle Combe Castle Combe Castle Combe Castle Combe Castle Combe
Submission date 2606/2002 Submission date Submission date Submission date Submission date Submission date No data ovailable Status Image: Application summary Texplorement changing room facilities Status Other Application type opplecations Application type Historic applications Application number N92/02387/FUL Address Castle Combe Chart Let Objec Provid Address Castle Combe Chronit Lid Upper Castle Combe Castle Combe Chronit Lid Upper Castle Combe Application number N92/02387/FUL Address Castle Combe Chronit Lid Upper Castle Combe Application summary erection of toilet block to replace existing portab Submission date 17/03/1997 Status Other Application type opplications Application summary erection of toilet block to replace existing portab Application number N95/022031/FUL Address Castle Combe Chronit Lid Upper Castle Combe Castle Combe Chronit Lid Upper Castle Combe Application number N95/022031/FUL Address Castle Combe Chronit Lid Upper Castle Combe Castle Combe Chronit Lid Upper Castle Combe Status Other Application number N95/022031/
Status Approval Status Other Application summary applications Application summary new toilet block new toilet block Application type applications M27/02337FUL Address M27/02337FUL Address Castle Combe Crastle Combe Crastle Combe Crastle Combe Costle Costle Combe Costle Combe Costle Costle Combe Costle C
Application summary replacement changing room facilities Application summary new toilet block new toilet block Application type application application Application number Margination Address Costle Combe Cristil Ltd Upper Castle Combe Castle Cambe Castle Castle Comb
Application type opplications Application number M97/0233/FUL Address Costle Combe Chruit Ltd Upper Costle Combe Submission date No data available Status Other Application number M98020201/FUL Address Castle Combe Castle Combe Existing portabus Status Other Application number M98020201/FUL Address Castle Combe Circuit Ltd Upper Costle Combe Castle Combe Circuit Ltd Upper Costle Combe Castle Combe Circuit Ltd Upper Costle Combe Application number M98020201/FUL Address Castle Combe Circuit Ltd Upper Costle Combe Castle Combe Circuit Ltd Upper Costle Combe Castle Combe Circuit Ltd Upper Costle Combe Application number M9802201/FUL Address Castle Combe Circuit Ltd Upper Costle Combe Castle Combe Circuit Ltd Upper Costle Combe Castle Combe Circuit Acomp; Rocing School, Castle Combe Circuit Ltd Upper Costle Combe Castle Combe Circuit Acomp; Rocing School, Submission date 25/J0/1996 Status Other Application number Ng9002135/FUL Address Castle Combe Circuit Castle
Application number N97/0233/FUL Address Castle Combe Circuit Ltd Upper Castle Combe Castle Combe Circuit Ramp; Racing School, C Castle Combe Circuit Ramp; Shi A TEY Application number N98/00215E/FLI Address Application number N98/00215E/FLI Address Application number N98/00215E/FLI Address
Application number N97/02337/FUL Address Castle Combe Circuit Ltd Upper Castle Combe Castle Combe Castle Combe Circuit Ltd Upper Castle Combe Castle Combe Castle Combe Castle Combe Castle Combe Castle Combe Castle Combe Castle Combe Castle Combe Castle Combe Castle Combe Circuit Ramp; Racing School, Castle Castle Combe, Chippenhom, Witthine, SN14 7EY Application summary erection of tollet block tollet block Submission date Naplication summary erection of hospitality and garage building Application summary erection of tollet block tollet block Submission date Naplication number Napplication number Application
Application number N97/02337/FUL Address Castle Combe Circuit Ltd Upper Castle Combe Castle Combe Castle Combe Circuit Ltd Upper Castle Combe Castle Combe Castle Combe Castle Combe Castle Combe Castle Combe Castle Combe Castle Combe Castle Combe Castle Combe Castle Combe Circuit Ramp; Racing School, Castle Castle Combe, Chippenhom, Witthine, SN14 7EY Application summary erection of tollet block tollet block Submission date Naplication summary erection of hospitality and garage building Application summary erection of tollet block tollet block Submission date Naplication number Napplication number Application
AddressCastle Combe Circuit Ltd Upper Castle Combe Castle Combe CASTLE COMBE/VATTON KEYNELLAddressCastle Combe Circuit Ltd Upper Castle Combe Castle Combe VATTON KEYNELLSubmission dateNo data availableSubmission dateJ703/1997StatusOtherStatusOtherApplication summaryerection of toilet block to replace existing portabApplication summaryerection of toilet block toilet blockApplication numberN9602091/FULApplication summaryApplication summaryApplication summaryAddressCastle Combe Castle Combe Castle Combe CASTLE COMBE/VATTON KEYNELLAddressCastle Combe Circuit Ltd Upper Castle Combe Castle Combe CASTLE COMBE/VATTON KEYNELLSubmission date25/00/1996StatusOtherApplication summaryerection of toilet blockStatusOtherAddressOtherStatusOtherApplication summaryerection of toilet blockStatusOtherAddressOtherStatusOtherApplication summaryerection of toilet blockStatusOtherApplication summaryerection of toilet blockStatusOtherApplication number19/1174/FULApplication summaryPaplication summaryApplication number19/1174/FULAddressCastle Combe Circuit & Racing School , Castle Combe, Chippenham, Wiltshire, SN14 7EYSubmission dateNo data availableStatusCastle Combe Circuit & Racing School , Castle Combe, Chippenham, Wiltshire, SN14 7EYSubmission dateNo data available<
Castle Combe CASTLE COMBE/YATTON KEYNELLCastle Combe YATTON KEYNELLSubmission dateNo data availableStatus17/03/1997StatusOtherStatusOtherApplication summaryerection of toilet block to replace existing portabApplication summaryerection of toilet block toilet blockApplication typeHistoric applicationsApplication typeapplication summaryapplication summaryApplication numberN9602091/FULApplication numberN990/02481/FULAddressCastle Combe Castle Comber Castle Combe Castle Castle Comber Castle Combe Castle Castle Comber Castle Comber Castle Combe Castle Castle Combe Castle Castl
StatusOtherStatusOtherApplication summaryerection of toilet block to replace existing portabStatusOtherApplication type Historic applications Application number N95602091/FUL Address Castle Combe Crastle LdUpper Castle Combe Status Other Status Other Application number N95602091/FUL Address Castle Combe Crastle LdUpper Castle Combe Castle Combe Crastle Combe Castle Combe Status Other Application number M99020125/FUL Address Castle Combe Circuit Castle Combe Choppenhom Sh14 7EY Status
Application summaryerection of toilet block to replace existing portabApplication summaryerection of toilet block toilet blockApplication type Historic applicationsApplication numberMS6/02091/FUICastle Combe Cristit Ltd Upper Costle CombeCastle Combe CASTLE COMBE/YATTON KEYNELLStabmission dateZ5/10/1996StatusOtherApplication summaryerection of toilet block toilet blockStatusApplication summaryerection of toilet block toilet blockApplication summaryerection of toilet block toilet block<
Application type Isitoric applications Application number N99/0231/FUL Address Castle Combe Circuit Ltd Upper Castle Combe Castle Combe Chippenham, Witshire, SN14 7EY Address Stotus Other Stotus Other Application number 19/11174/FUI Application number N99/00125/FUI Address Castle Combe Circuit Castle Combe Chippenham SN14 7EY Submission date Application number Submission date No datta available Submission date Submission date Stotus No datta available Submission date Jobri 1999 Stotus Idtem visitaria Stotus Other
AddressNo data availableN99602091/FULAddressN9902481/FULAddressCastle Combe Circuit Ltd Upper Castle Combe Castle Combe CASTLE COMBE/VATTON KEYNELLAddressCastle Combe Circuit & damp; Racing School, Castle Combe, Chippenham, Wiltshire, SN14 7EYSubmission date25/10/1996Submission dateNo data availableApplication summaryerection of toilet block toilet blockStatusOtherApplication number19/11174/FULApplication numberN99/00125/FULAddressCastle Combe Circuit Castle Combe Chippenham SN14 7EYApplication numberN99/00125/FULAddressNo data availableSubmission dateN99/00125/FULSubmission dateNo data availableSubmission dateN99/00125/FULSubmission dateNo data availableSubmission dateN99/00125/FULSubmission dateNo data availableSubmission dateN99/00125/FULSubmission dateNo data availableSubmission dateMaplication numberSubmission dateNo data availableSubmission dateM99/00125/FULSubmission dateNo data availableSubmission dateM19/01/1999StatusIdota availableSubmission dateM19/01/1999StatusIdota availableSubmission dateM19/01/1999StatusIdota availableStatusOther
AddressNo data availableN99602091/FULAddressN9902481/FULAddressCastle Combe Circuit Ltd Upper Castle Combe Castle Combe CASTLE COMBE/VATTON KEYNELLAddressCastle Combe Circuit & damp; Racing School, Castle Combe, Chippenham, Wiltshire, SN14 7EYSubmission date25/10/1996Submission dateNo data availableApplication summaryerection of toilet block toilet blockStatusOtherApplication number19/11174/FULApplication numberN99/00125/FULAddressCastle Combe Circuit Castle Combe Chippenham SN14 7EYApplication numberN99/00125/FULAddressNo data availableSubmission dateN99/00125/FULSubmission dateNo data availableSubmission dateN99/00125/FULSubmission dateNo data availableSubmission dateN99/00125/FULSubmission dateNo data availableSubmission dateN99/00125/FULSubmission dateNo data availableSubmission dateMaplication numberSubmission dateNo data availableSubmission dateM99/00125/FULSubmission dateNo data availableSubmission dateM19/01/1999StatusIdota availableSubmission dateM19/01/1999StatusIdota availableSubmission dateM19/01/1999StatusIdota availableStatusOther
Application numberN956/02091/FULApplication numberN996/02091/FULApplication numberN999/02481/FULAddressCastle Combe Cricuit Ltd Upper Castle Combe Castle Combe CASTLE COMBE/VATTON KEYNELLAddressCastle Combe Cricuit & amp; Racing School , Castle Combe, Chippenham, Wiltshire, SN14 7EYSubmission date25/10/1996Submission dateNo data availableApplication summaryerection of toilet block toilet blockStatusOtherApplication number19/11174/FULApplication numberN9900125/FULAddressCastle Combe Cricuit & Racing School , CastleApplication numberApplication number19/11174/FULApplication numberN9900125/FULAddressCastle Combe Cricuit & Racing School , CastleAddressSubmission dateNo data availableApplication numberSubmission dateNo data availableApplication numberSubmission dateNo data availableSubmission dateSubmission dateSubmission dateMarceStatusOtherStatusSubmission dateStatus<
AddressCastle Combe Circuit Ltd Upper Castle Combe Castle Combe CASTLE COMBE/YATTON KEYNELLAddressCastle Combe, Chippenham, Wiltshire, SN14 7EYSubmission date25/10/1996Submission dateNo data availableStatusOtherStatusOtherApplication summaryerection of toilet block toilet blockStatusOtherApplication typeapplicationsApplication typeerection of hospitality and garage buildingApplication number19/11174/FULApplication numberN99/00125/FULAddressCastle Combe Circuit & Castle Combe Chippenham Shi 47 FYApplication numberN99/00125/FULSubmission dateNo data availableSubmission date13/01/1999StatusOtherStatusOther
Castle Combe CASTLE COMBE/YATTON KEYNELLCastle Combe, Chippenham, Wiltshire, SN14 7EYSubmission date25/10/1996Submission dateNo data availableStatusOtherStatusOtherApplication summaryerection of toilet block toilet blockApplication summaryerection of hospitality and garage buildingApplication typeapplicationsApplication typeHistoric applicationsApplication number19/11174/FULApplication numberNy9900125/FULAddressCastle Combe Circuit Castle Combe Chippenham SN14 7EYAddressCastle Combe Circuit & Racing School , Castle Combe, Chippenham, Wiltshire, SN14 7EYSubmission dateNo data availableSubmission date13/01/1999StatusSystemsStatusOther
StatusOtherStatusOtherApplication summaryerection of toilet block toilet blockApplication summaryerection of hospitality and garage buildingApplication typeapplicationsApplication number19/1174/FULApplication numberN/99/00125/FULAddressCastle Combe Circuit Castle Combe Chippenham SN14 7FYAddressCastle Combe Circuit & Racing School , Castle Combe, Chippenham, Wiltshire, SN14 7FYSubmission dateNo data availableSubmission dateJa/1199StatusOtherStatusOther
Application summaryerection of toilet block toilet blockApplication summaryerection of hospitality and garage buildingApplication typeapplicationsApplication typeHistoric applicationsApplication number19/1174/FULApplication numberN/99/0125/FULAddressCastle Combe Circuit Castle Combe Chippenham SN14 7EYAddressCastle Combe Circuit & Racing School, Castle Combe, Chippenham, Wiltshire, SN14 7EYSubmission dateNo data availableSubmission date3ubmission date13/01/1999StatusIstatusOtherIstatusIstatusIstatus
Application type applications Application number 19/1174/FUL Address Castle Combe Circuit Castle Combe Chippenham SN14 7EY Submission date No data available Status Other
Application number19/1174/FULApplication numberN/99/00125/FULAddressCastle Combe Circuit Castle Combe Chippenham SN14 7EYAddressCastle Combe Circuit & Racing School , Castle Combe, Chippenham, Wiltshire, SN14 7EYSubmission dateNo data availableSubmission date13/01/1999StatusImage: ApprovedStatusOther
Application number19/1174/FULApplication numberN/99/00125/FULAddressCastle Combe Circuit Castle Combe Chippenham SN14 7EYAddressCastle Combe Circuit & Racing School , Castle Combe, Chippenham, Wiltshire, SN14 7EYSubmission dateNo data availableSubmission date13/01/1999StatusImage: ApprovedStatusOther
Application number19/1174/FULApplication numberN/99/00125/FULAddressCastle Combe Circuit Castle Combe Chippenham SN14 7EYAddressCastle Combe Circuit & Racing School , Castle Combe, Chippenham, Wiltshire, SN14 7EYSubmission dateNo data availableSubmission date13/01/1999StatusImage: ApprovedStatusOther
AddressCastle Combe Circuit Castle Combe Chippenham SN14 7EYAddressCastle Combe Circuit & Racing School , Castle Combe, Chippenham, Wiltshire, SN14 7EYSubmission dateNo data availableSubmission date13/01/1999StatusImage: ApprovedStatusOther
SN14 7EY Combe, Chippenham, Wiltshire, SN14 7EY Submission date No data available Submission date 13/01/1999 Status Image: Approved Status Other
Status 🖉 Approved Status Other
Application summary extension to existing bridgestone building and Application summary extension to existing earth banking at westway
Application type \blacklozenge Historic applications Application type \blacklozenge Historic applications
Application number N/99/01823/DOC Application number N/05/01209/FUL
Address Castle Combe Circuit & Racing School , Castle Address Castle Combe Circuit , Castle Combe, Chippenham, Combe, Chippenham, Wiltshire, SN14 7EY Wiltshire, SN14 7EY
Combe, Chippenham, Wiltshire, SN14 7EY Wiltshire, SN14 7EY
Combe, Chippenham, Wiltshire, SN14 7EY Wiltshire, SN14 7EY Submission date 23/07/1999
Combe, Chippenham, Wiltshire, SN14 7EY Wiltshire, SN14 7EY



Planning Constraints

Local Planning Authority (LPA)	Wiltshire LPA
LPA Size	796,946 acres / 322,513 hectares
Local Plan	Available to view here
Local Conservation Area	No



👾 Addland data tips

Planning permission is often required for development, which includes improvements, building works or changing the use of existing buildings. For example, if you want to carry out works to your home or build on your land you may need to apply to the **Local Planning Authority** for the appropriate planning permission.

Before you make any changes, it is important to first find out if you need planning permission, without this any unauthorised works could be subject to planning enforcement action and you may be required to restore the land or property to its previous state or use. The **Local Plan** can be a great first step to check the designated development areas for this area.

- **Planning Constraints** such as **Conservation Areas** can restrict or effect your development options. It is important to check if your title is within a local conservation area as well as understanding your proximity to other protected areas such as **Greenbelt** and **Public Rights of Way** before moving ahead with your application, this information is also found in your report.

Data References

Va

Title Summary HM Land Registry

Address Base+



Area Insights

Open Street Map (OSM) National Chargepoint Registry (NCR) Department of Education (England and Wales) Police.UK



Protected Areas

Department for Environment, Food and Rural Affairs (DEFRA) Historic England



Climate & Environmental Department for Environment, Food and Rural Affairs (DEFRA) British Geological Survey (BSG)

Transport & Infrastructure

Ordnance Survey National Grid ArcGIS (HS2 Impact Zones) Right of Way (RoW) Register Open Street Map (OSM) Department for Environment, Food and Rural Affairs (DEFRA)



Terrain & Agriculture

Natural England Corine Land Classification (CLC) Environment Agency (England and Wales) Ordnance Survey



Energy & Networks

Transmission Entry Capacity Open Street Map (OSM) Energy Performance Certificate Register (EPC)




Investment & Values

HM Land Registry Energy Performance Certificate Register (EPC) National House Price Index (HPI)



Planning & Development Local Planning Authorities (England and Wales) Historic England







Scan the code to access the digital version of this report on addland.com

Data references for this report include, but are not limited to; HMLR, Ordnance Survey, EPC, Historic England, Natural England, DEFRA.

Information provided in this report is for guidance purposes only. Addland undertakes reasonable precautions to ensure that the accuracy and validity of data shown on the Platform and our products is correct. The Property and Land Report and its data contents is for information and guidance only and cannot be relied upon in relation to the sale or purchase of any land or property, for which you should undertake the necessary legal searches and due diligence. This includes but is not limited to appointing solicitors, surveyors and other professionals required to provide advice in relation to any offer and sales transaction.

All information provided by Addland should not be regarded as, or relied upon, as being comprehensive. Information will be provided on the basis of data and materials which were available at the relevant time, we cannot guarantee that the information in this report is error-free. The information provided should not be regarded as definitive or relied upon to the exclusion of other information, opinions and judgements which may be relevant and of which you should be aware. Addland Land Report Copyright 2025